TO. Nick Agbobu

Engineering, Budget, and Office Operations

FROM. Robert Swartz
Field Operations /

CONSOLIDATED SEWER MAINTENANCE DISTRICT CONDITION ASSESSMENT PROGRAM REPORT PROJECT Y0TV0506F

This memo is to inform you that as part of the Sewer Condition Assessment Program, the County of Los Angeles Department of Public Works Consolidated Sewer Maintenance District has completed the closed-circuit television inspection of 24,123 feet or 100 percent of the unincorporated County/Malibu area's sewer system.

The enclosed report outlines the structural and maintenance ratings of your system based on the Pipeline Assessment and Certification Program's rating methodology Included in the report are the following:

- Condition Assessment Report
- Project Overview Map (Enclosure 1)
- Quick Maintenance Rating Report Priority List and Quick Maintenance Rating Map (Enclosure 2)
- Quick Structural Rating Report Priority List and Quick Structural Rating Map (Enclosure 3)
- Infrastructure Inspection Reports for Grades 4 and 5 (Enclosure 4)

The Condition Assessment Report will provide you with details regarding the maintenance and structural condition of our sewer mainlines. This information can be included in our agency's Sewer System Management Plan as a reference in Chapter 8.0, System Evaluation and Capacity Assurance Plan The segments with critical maintenance issues have been cleaned and, in some instances, have been incorporated into our routine cleaning schedule for continued monitoring. In addition, the segments with severe structural defects have either been repaired or will be scheduled for repair as part of the ongoing Accumulative Capital Outlay Project.

PK:kk

Attach.

bc. RS, FV, File (YOTV0506F), SPINDLE

## CONDITION ASSESSMENT REPORT COUNTY OF LOS ANGELES DEPARTMENT OF PUBLIC WORKS CONSOLIDATED SEWER MAINTENANCE DISTRICT

PROJECT NAME: Y0TV0506F PROJECT MGR: Fernando Villaluna PROJECT DATE: 06/27/06 – 08/04/06 CONTACT NO: (626) 300-3380

SUP. DISTRICT(s): 3 MAP PAGE(S): 1016, 1029, 1123 & 1158

Report By: Phyo Kyaw Report Date: 01/06/09

#### **INTRODUCTION**

As part of the Sewer Condition Assessment Program, the County of Los Angeles Department of Public Works Consolidated Sewer Maintenance District has completed the closed-circuit television (CCTV) inspection of 24,123 feet or 100 percent of the Unincorporated County/ Malibu Area's sewer system.

The Sewer Condition Assessment Program utilizes the Pipeline Assessment and Certification Program (PACP) Quick Rating methodology to rank the structural and maintenance condition of your system based on industry standards.

#### PROJECT AREA AND DESCRIPTION

Project Y0TV0506F included sewer lines located in Unincorporated County of Los Angeles area and the Cities of Agoura Hills, Calabasas, Hidden Hills, Malibu, Rancho Palos Verdes and Westlake Village. Enclosed for your reference is an overview map of the project area (Enclosure 1).

#### **DEFECT GRADE DESCRIPTION**

The Quick Rating indicates the number of occurrences for the highest severity grade for each pipe segment for either maintenance or structural defects. A grade of 1 indicates that a pipe segment is in excellent condition with minor defects, while a grade of 5 indicates that a pipe segment may require immediate attention. A detailed breakdown of the five possible defect grades is as follows:

Grade	Description	Estimate time to Failure
1:	EXCELLENT: Minor Defects.	Unlikely in the foreseeable future
2:	GOOD: Defects that have not begun to deteriorate.	20 years or more
3:	FAIR: Moderate defects that will continue to deteriorate.	10 to 20 years
4:	POOR: Sever defects that will become grade 5 defects within the foreseeable future.	5 to 10 years
5:	IMMEDIATE ATTENTION: Defects requiring immediate attention.	Has failed or will likely fail within the next 5 years

#### MAINTENANCE REPORT

Our inspection revealed that approximately 77.5 percent of the system televised was free of blockages or restrictions that would impede sewer flows. However, the remaining 22.5 percent of the inspected pipe segments within the Unincorporated County/ Malibu Area had a PACP maintenance grade of 4 or 5 as indicated in the Quick Maintenance Rating Table shown below. These segments have been incorporated into our routine cleaning schedule with corrective action taken as noted on the Quick Maintenance Rating Report Priority List (Enclosure 2). Also included is a color-coded map showing the guick maintenance rating for each pipe segment.

#### QUICK MAINTENANCE RATING TABLE

DEFECT GRADE	PIPE LENGTH (FT)	PERCENT TOTAL INSPECTED PIPE LENGTH	NO. SEGMENTS
1: Excellent	6,629	27.5	35
2: Good	9,456	39.2	46
3: Fair	2,607	10.8	12
4: Poor	4,542	18.8	24
5: Immediate Attention	889	3.7	5
TOTAL	24,123	100.0	122

#### STRUCTURAL REPORT

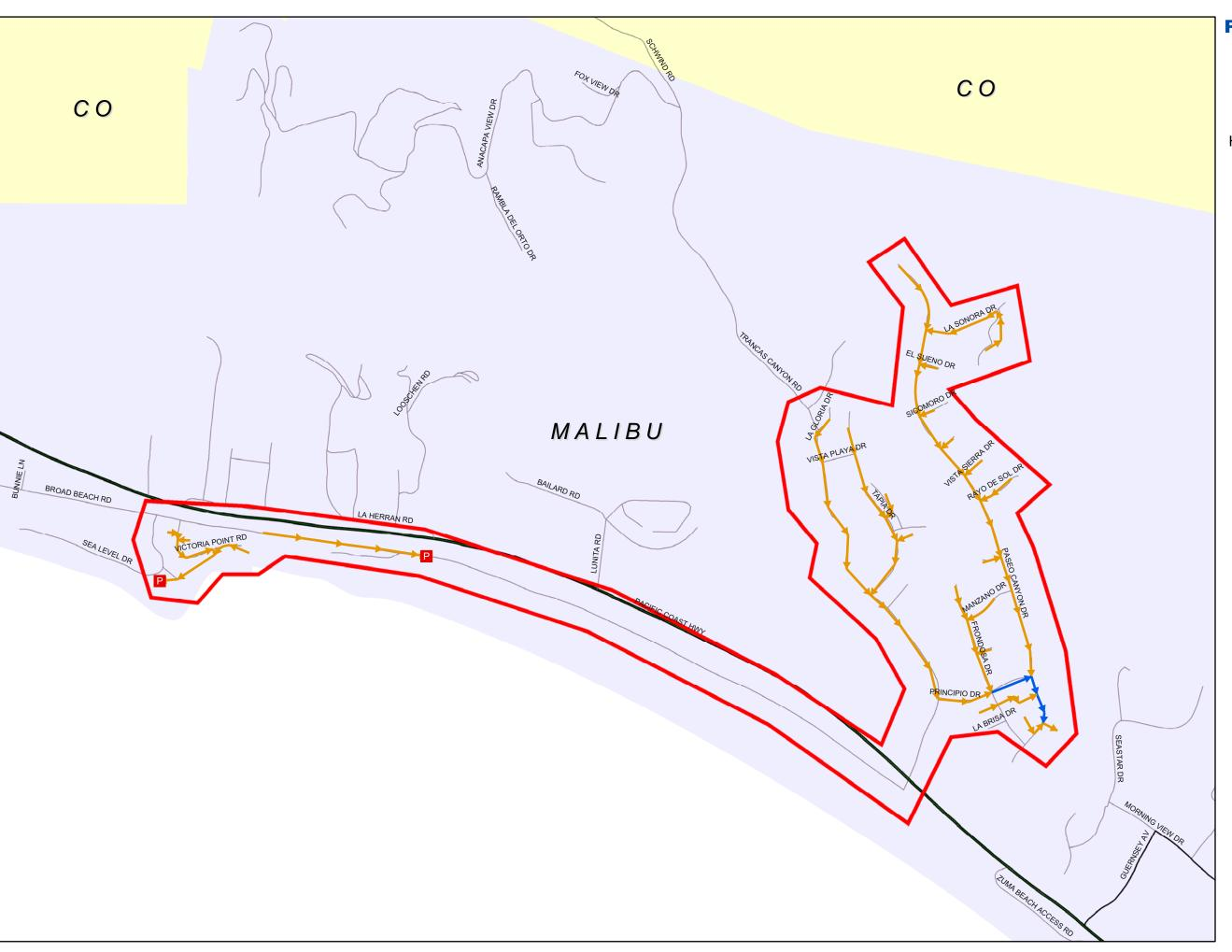
Our inspection revealed that approximately 99.1 percent of the inspected pipe segments within the Unincorporated County/ Malibu Area were free of severe structural defects. However, the remaining 0.9 percent of the inspected pipe segments had a PACP structural grade of 4 or 5 as indicated in the Quick Structural Rating Table shown below. These segments have been placed on a priority list based on the severity and the need for action. Item 2 in the Quick Structural Rating Report Priority List (Enclosure 3) will be repaired by County forces. A color-coded map showing the Quick Structural Rating for each pipe segment is located in Enclosure 3. Copies of the actual inspection reports for these 2 segments are included in Enclosure 4.

#### **QUICK STRUCTURAL RATING TABLE**

DEFECT GRADE	PIPE LENGTH (FT)	PERCENT TOTAL INSPECTED PIPE LENGTH	NO. SEGMENTS
1: Excellent	20,534	85.1	106
2: Good	1,115	4.6	5
3: Fair	2,271	9.4	9
4: Poor	203	0.9	2
5: Immediate Attention	0	0.0	0
TOTAL	24 123	100.0	122

## **ENCLOSURE 1:**

**Project Overview Map** 

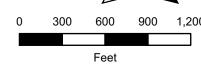


#### **PROJECT OVERVIEW MAP**

# YOTVO506F

Supervisorial District 3 4
City of Agoura Hills, Calabasas,
Hidden Hills, Malibu, Rancho Palos
Verdes, Westlake Village
County Unincorporated





#### Legend

#### **SMD Sanitary Sewers**

— Other

4

15

#### **SMD Manholes**

Other

#### MH Type

Standard

⊗ Siphon

\ \_

**♦** Trap

Shallow

Drop

P SMD Pump Satations

WTP SMD Treatment Plants

#### Maintained by Others:

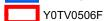
Trunk Sewerlines

---- Non SMD Sanitary Sewers

Trunk Mh

Non SMD Maintained MH

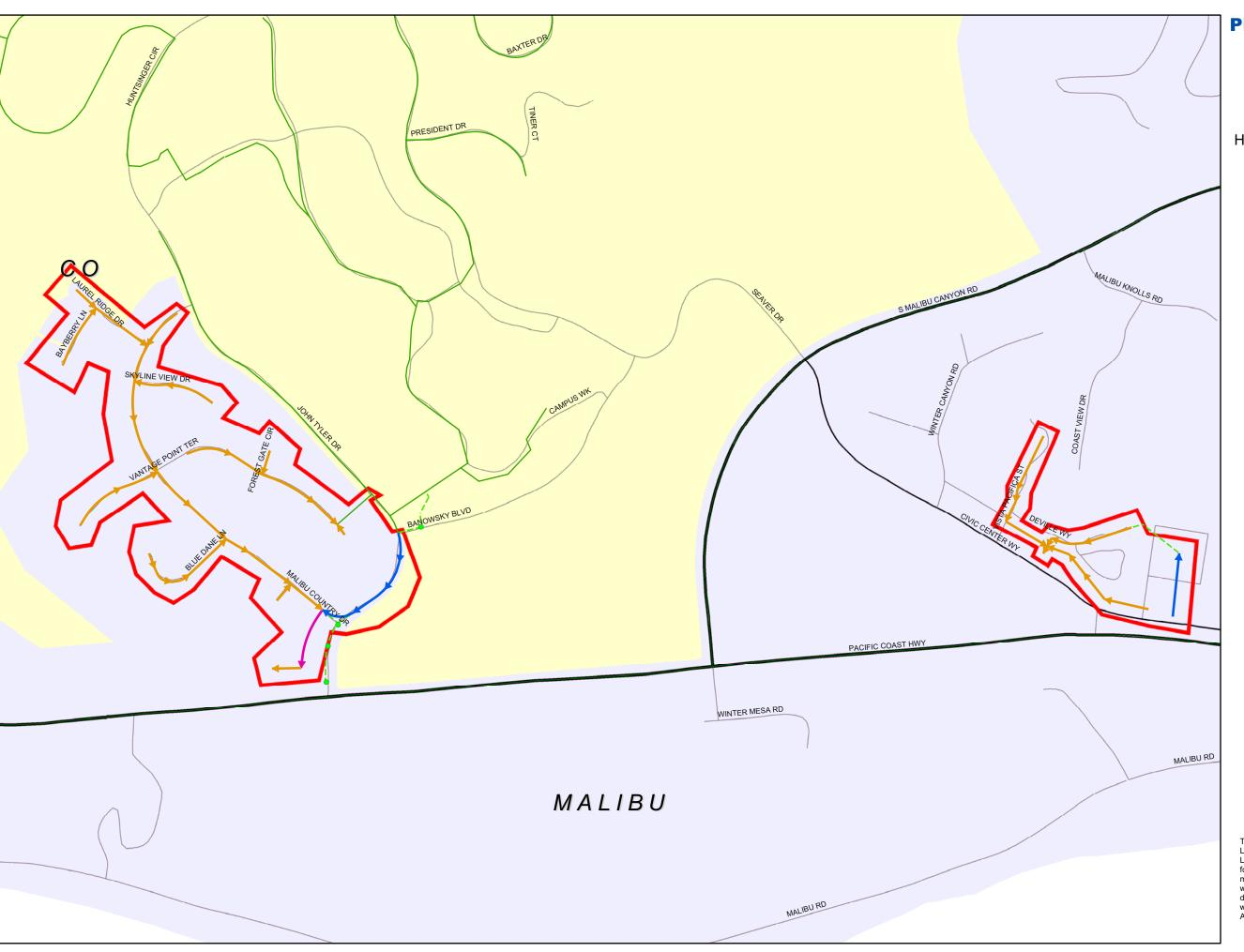
SMD Operations Maps



This map is intended only for internal operations of the Los Angeles County Sewer Maintenance Districts. Los Angles County expressly disclaims any liability for any inaccuracies which may be present in this map. Data contained in this map is produced in whole or part from the Thomas Bros. Maps digital database. This map is copyrighted, and reproduced with permission granted, by Thomas Bros. Maps . All rights reserved.

#### SEPTEMBER 2008

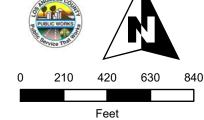
Y0TV0506F\_Overview.mdx



#### **PROJECT OVERVIEW MAP**

# YOTVO506F

Supervisorial District 3 4
City of Agoura Hills, Calabasas,
Hidden Hills, Malibu, Rancho Palos
Verdes, Westlake Village
County Unincorporated



#### Legend

#### **SMD Sanitary Sewers**

Other
 → 4
 → 8
 → 10
 → 12
 → 15
 → 18

#### **SMD Manholes**

Other

#### MH Type

Standard

\_

 $\otimes$  Siphon

♦ Trap

Shallow

▲ Drop

P SMD Pump Satations

WTP SMD Treatment Plants

#### Maintained by Others:

Trunk Sewerlines

---- Non SMD Sanitary Sewers

Trunk Mh

Non SMD Maintained MH

SMD Operations Maps
Y0TV0506F

This map is intended only for internal operations of the Los Angeles County Sewer Maintenance Districts. Los Angles County expressly disclaims any liability for any inaccuracies which may be present in this map. Data contained in this map is produced in whole or part from the Thomas Bros. Maps digital database. This map is copyrighted, and reproduced with permission granted, by Thomas Bros. Maps . All rights reserved.

#### SEPTEMBER 2008

Y0TV0506F\_Overview.mdx

## **ENCLOSURE 2:**

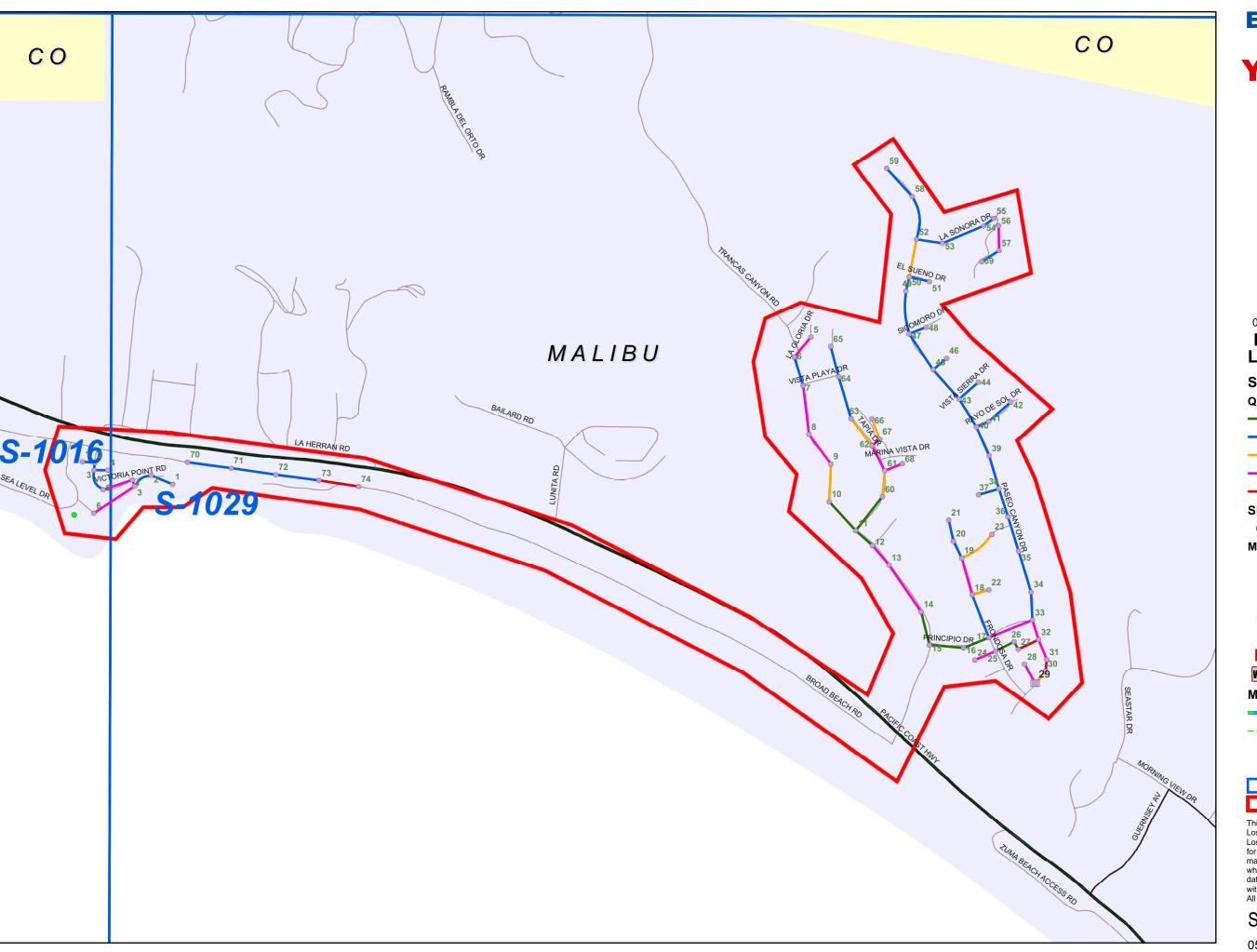
- Quick Maintenance Rating Report Priority List
- Quick Maintenance Rating Map

# ENCLOSURE 2 QUICK MAINTENANCE RATING REPORT PRIORITY LIST CITY OF MALIBU (Y0TV0506F) as of 08/04/06

Item No.	QMR	Start MH	End MH	Street	Observation	Corrective Action Taken
1	512C	1029-0031	1029-0030	PASEO CANYON DR	Camera underwater	Hydrojet (Completed 11/13/08)
2	5123	1029-0073	1029-0074	BROAD BEACH RD	Obstacle: 247'	Remove obstacle (Completed 11/10/08)
3	5121	1123-0003	1123-0002	EASEMENT between CIVIC CENTER and DE VILLE	Roots	Rodder (Completed 11/10/08))
4	5121	1123-0043	1123-0044	JOHN TYLER DR	Deposit	Hydrojet (Completed 10/21/08)
5	5121	1029-0027		EASEMENT by PRINCIPIO and PASEO CANYON	Roots	Rodder (Completed 01/09/08)
6	4531	1029-0025	1029-0024	EASEMENT by LA BRISA and FRONDOSA	Roots	Hydrojet (Completed 11/13/08)
7	4332	1029-0008	1029-0009	TRANCAS CYN DR	Roots	Hydrojet (Completed 10/21/08)
8	4331	1029-0061	1029-0062		Roots	Hydrojet (Completed 10/21/08)
9	4325	1029-0033	1029-0032	PASEO CANYON DR	Water Sag	Hydrojet (Completed 01/09/08)
10	4132	1029-0006	1029-0005	LA GLORIA DR	Roots	Hydrojet (Completed 10/21/08)
11	4122	1029-0003	1016-0006	VICTORIA POINT RD	Grease; Roots	Rodder (Completed 11/28/07)
12	4122	1016-0005	1029-0004	VISTA POINT RD	Roots	Rodder (Completed 11/10/08)
13	4122	1029-0004	1029-0003	VISTA POINT RD	Pipe alignment change	No action needed.
14	4121	1123-0025		SKYLINE VIEW DR	Camera underwater	Hydrojet (Completed 10/21/08)
15	4121	1029-0029		EASEMENT by FRONDOSA and PASEO CANYON	Roots	Rodder (Completed 08/21/07)
16	4121	1029-0057	1029-0056	EASEMENT by LA SONORA	Roots	Rodder (Completed 11/12/08)
17	411D	1123-0001	1158-0002	EASEMENT by DE VILLE	Roots	Rodder (Completed 10/23/08)
18	411D	1123-0001	1123-0002	EASEMENT by DE VILLE	Roots	Hydrojet (Completed 11/13/08)
19	4112	1029-0067	1029-0062	EASEMENT by MARINA VISTA and TAPIA	Roots	Hydrojet (Completed 11/13/08)
20	4100	1123-0009	1123-0106	VISTA PACIFICA ST	Camera underwater	Hydrojet (Completed 10/21/08)
21	4100	1123-0007	1123-0006	EASEMENT by VISTA PACIFICA and CIVIC CENTER	Pipe alignment change	No action needed.
22	4100	1029-0017	1029-0033	PRINCIPIO DR	Camera underwater	Hydrojet (Completed 3/11/08)
23	4100	1029-0032	1029-0031	PASEO CANYON DR	High water mark	No action needed.

The following line segments received a Quick Maintenance Rating of above 4000 due to the observation of Root Ball or Deposit inside the lateral connection. CSMD does not maintain lateral lines: it is the responsibility of the parcel owner to maintain their respective lateral lines to facilitate the flow of wastewater from their property to the mainline. Therefore, these lines were not included on the Prioirty List above identified with maintenance deficiencies in need of immediate attention by CSMD.

Item No.	QMR	Start MH	End MH	Street	Observation
1	4311	1029-0061	1029-0068	EASEMENT by MARINA	Roots in lateral
				VISTA and TAPIA	
2	4231	1029-0012	1029-0013	TRANCAS CYN DR	Roots in lateral
3	4231	1029-0013	1029-0014	TRANCAS CYN DR	Roots in lateral
4	4222	1029-0019	1029-0018	FRONDOSA DR	Roots in lateral
5	4122	1123-0106	1123-0107	VISTA PACIFICA ST	Roots in lateral
6	4121	1029-0007	1029-0008	TRANCAS CYN DR	Roots in lateral



# CCTV PROJECT YOTVO506F

Supervisorial District 3 MALIBU

QUICK
MAINTENANCE
RATING
(QMR)





930

1,240

0 310

Legend Feet

#### **SMD Sanitary Sewers**

QMR

1: EXCELLENT

2: GOOD

--- 3: FAIR

--- 4: POOR

5: IMMEDIATE ATTENTION

#### **SMD Manholes**

Other

#### **MH Type**

Standard

⊗ Siphon

Trap

Shallow

▲ Drop

P SMD Pump Satations

WTP SMD Treatment Plants

#### Maintained by Others:

Trunk Sewerlines

--- Non SMD Sanitary Sewers

Trunk Mh

Non SMD Maintained MH



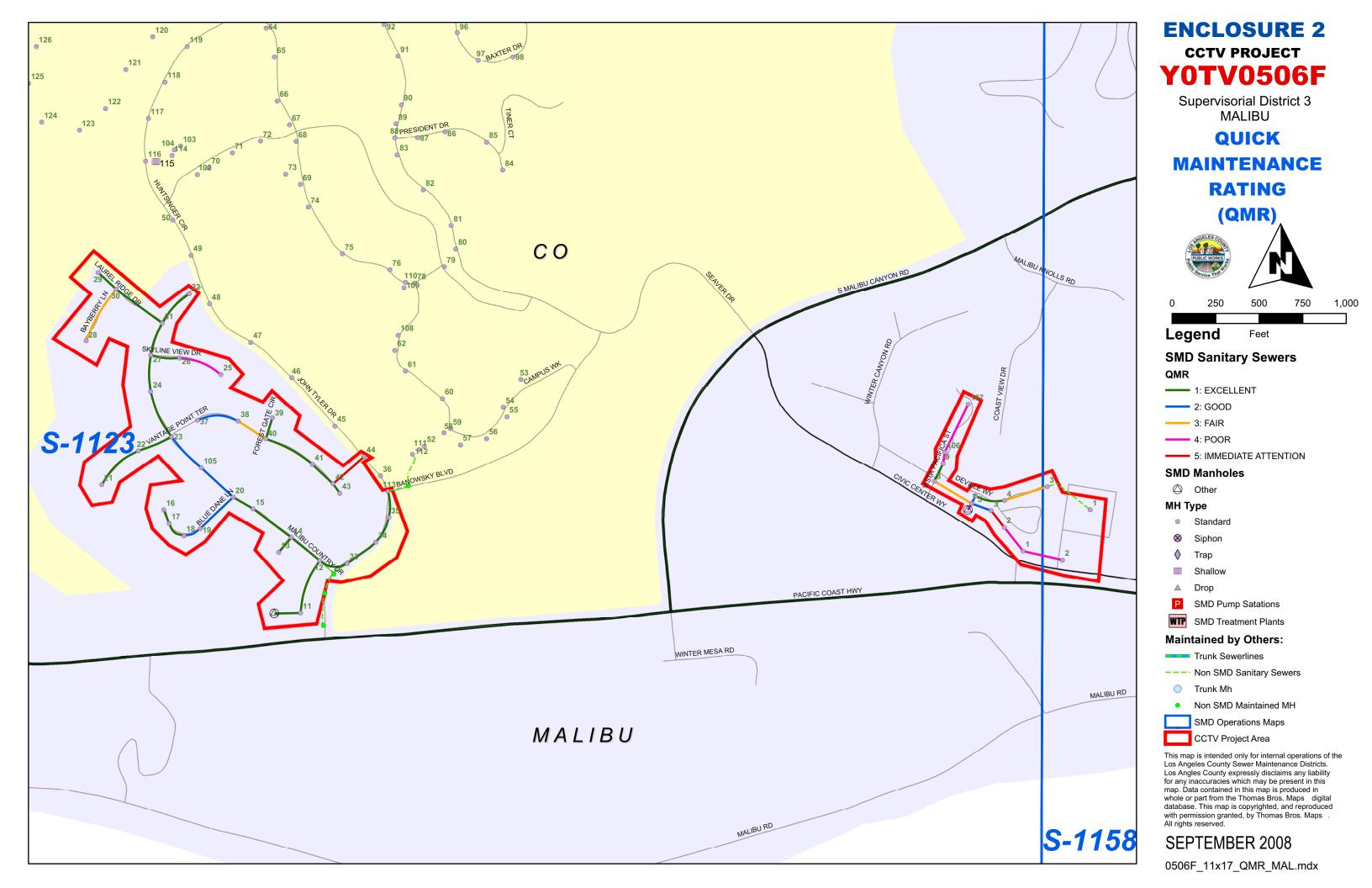
SMD Operations Maps

CCTV Project Area

This map is intended only for internal operations of the Los Angeles County Sewer Maintenance Districts. Los Angles County expressly disclaims any liability for any inaccuracies which may be present in this map. Data contained in this map is produced in whole or part from the Thomas Bros. Maps digital database. This map is copyrighted, and reproduced with permission granted, by Thomas Bros. Maps . All rights reserved.

#### SEPTEMBER 2008

0506F\_11x17\_QMR\_MAL.mdx



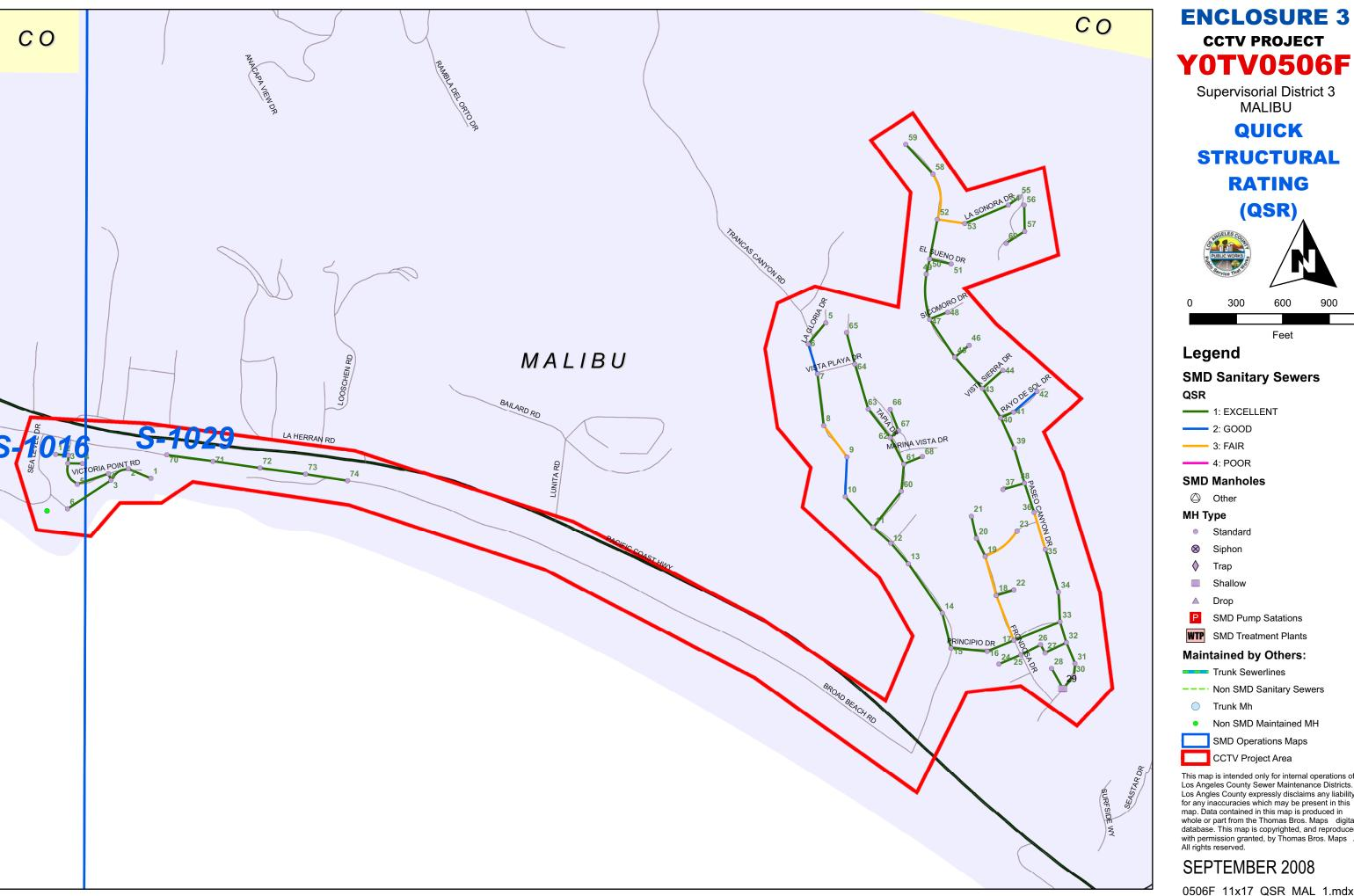
### **ENCLOSURE 3:**

- Quick Structural Rating Report Priority List
- Quick Structural Rating Map

# ENCLOSURE 3 QUICK STRUCTURAL RATING REPORT PRIORITY LIST CITY OF MALIBU (Y0TV0506F)

as of 08/04/06

Item No.	QSR	Start MH	End MH	Street	Observation: Location	Proposed Corrective Method	Length of Repair (FT)
1	4100	1123-0012	1123-0033	JOHN TYLER DR	Fracture: 93'	Structural integrity intact. No action needed.	-
2	4100	1123-0005	1123-0007	DEVILLE WAY	Hole: End MH	CSMD will repair MH base.	-



## **ENCLOSURE 3 CCTV PROJECT**

Supervisorial District 3 MALIBU

**QUICK STRUCTURAL RATING** (QSR)



1,200 Feet

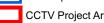
#### **SMD Sanitary Sewers**

P SMD Pump Satations

--- Non SMD Sanitary Sewers

Non SMD Maintained MH

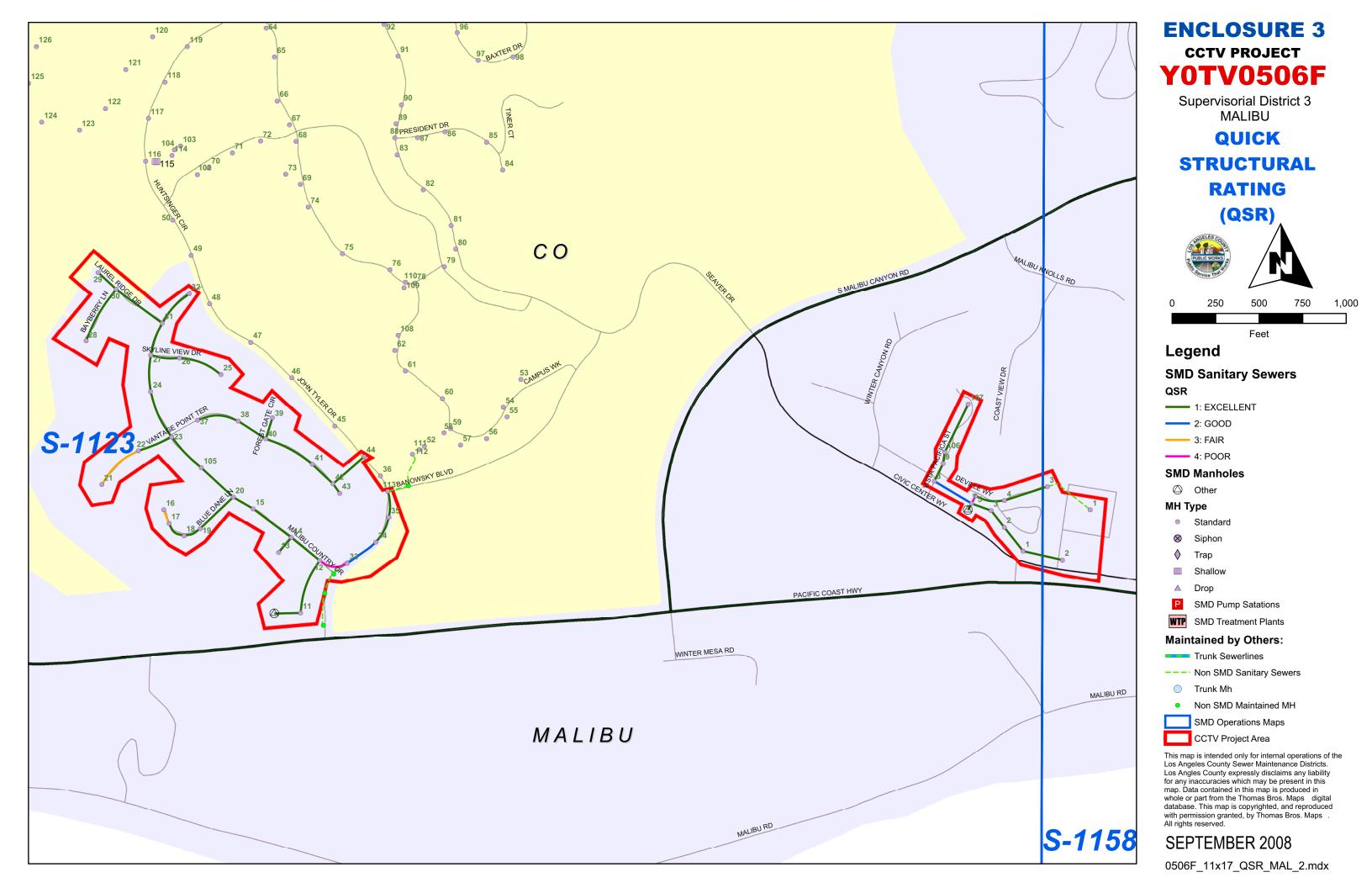
SMD Operations Maps



This map is intended only for internal operations of the Los Angeles County Sewer Maintenance Districts. Los Angles County expressly disclaims any liability for any inaccuracies which may be present in this map. Data contained in this map is produced in whole or part from the Thomas Bros. Maps digital database. This map is copyrighted, and reproduced with permission granted, by Thomas Bros. Maps . All rights reserved.

#### SEPTEMBER 2008

0506F\_11x17\_QSR\_MAL\_1.mdx



## **ENCLOSURE 4:**

Infrastructure Inspection Reports for Grades 4 and 5



National Plant Services, INC. 1461 Harbor Avenue Long Beach, CA 90813-2741 Tel: (800) 445-3614, Fax: (562) 495-1528

#### Inspection report

Date:	P.O.#:	Weather:	Surveyed By:	section number: 502	PSR:
20060726	YOTV0506F	1 Dry	NPS-D. Beck		32251
Total Pipe Length:	Survey Customer:	System Owner:	Clean Date:	Pre-Cleaned:	Map Grid #:
134.93	LACDPW	MAL		J Jetting	1123

Street:	JOHN TYLER DR	Flow Control:	N No	ot Controlled	Start MH:	1123-0012
City:	MAL	Year Renewed			End MH:	1123-0033
Location Cod	e: C Light Highway	Tape/Media #:	003		Total length surveyed	: 134.93 ft
Purpose: F Routine Asseessment			Dia/Height: C Circula	ar 10/10		

Material: VCP Vitrified Clay Pipe Pipe Joint length: Use: SS Sanitary Lining:

Drain. Area: 1123 Category:

Comment:

Location details:

QSR

0000

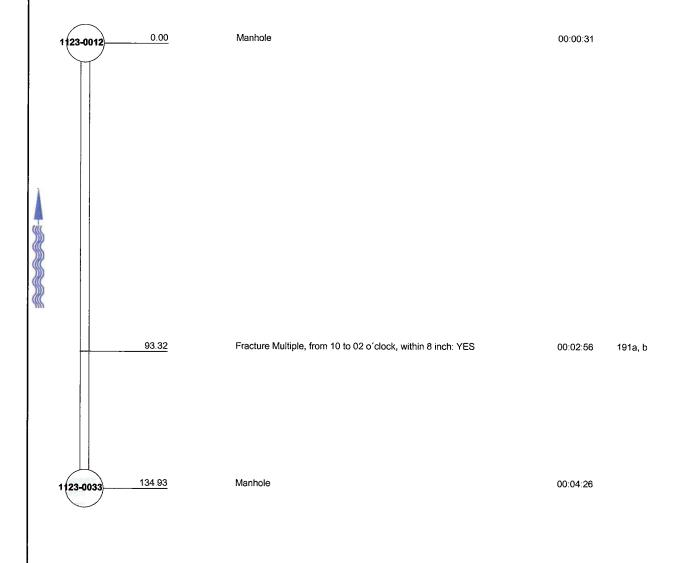
QMR

0000

SPR

0

1:350 position observation MPEG photo grade



OPR

SPRI

MPRI

OPRI

MPR



National Plant Services, INC.

1461 Harbor Avenue
Long Beach, CA 90813-2741
Tel: (800) 445-3614, Fax: (562) 495-1528

MPEG

MPRI

OPRI

photo

grade

#### Inspection report

			<u>•</u>		
Date: <b>20060726</b>	P.O.#: <b>YOTV0506F</b>	Weather: 1 Dry	Surveyed By: NPS-D. Beck	section number: 508	PSR: <b>32243</b>
Total Pipe Length: 47.81	Survey Customer: LACDPW	System Owner: MAL	Clean Date:	Pre-Cleaned: J Jetting	Map Grid #: 1123

Street:	DEVILLE WAY	Flow Control:	N N	ot Controlled		Start MH:	1123-0005	
City:	MAL	Year Renewed				End MH:	1123-0007	
Location Code: C Light Highway		Tape/Media #:	003			Total length sur	rveyed: 47.81 ft	
Purpose:	F Routine Asseessment			Dia/Height:	C Circul	ar 8/8		
Use:	SS Sanitary			Material: VCP Vitrified Clay Pipe Pipe Joint length:				
Drain. Area:	1123			Lining: Category:				
Comment:								

Location details:

QSR

4100

QMR

0000

SPR

4

1 125

position

observation

1 23-0005	0.00	Manhole	00:00:24		
	5.69	Roots Fine Joint, from 03 to 04 o'clock, within 8 inch: YES	00:00:52	226a	
	23.25	Obstacles In Joint, 5 % of cross sectional area, from 11 to 01 o'clock, Remark: gasket	00:02:14	227a	
	<u>27.45</u>	Roots Fine Joint, from 03 to 04 o'clock, within 8 inch: YES	00:02:47	228a	
	45.31	Hole, from 06 to 07 o'clock, within 8 inch: YES	00.03.31	229a	S 4
1 23-0007	47 81	Manhole	00:04:32		

OPR

MPR